READY FOR FIXTURING



Hamilton, Ontario







For more information, please contact:

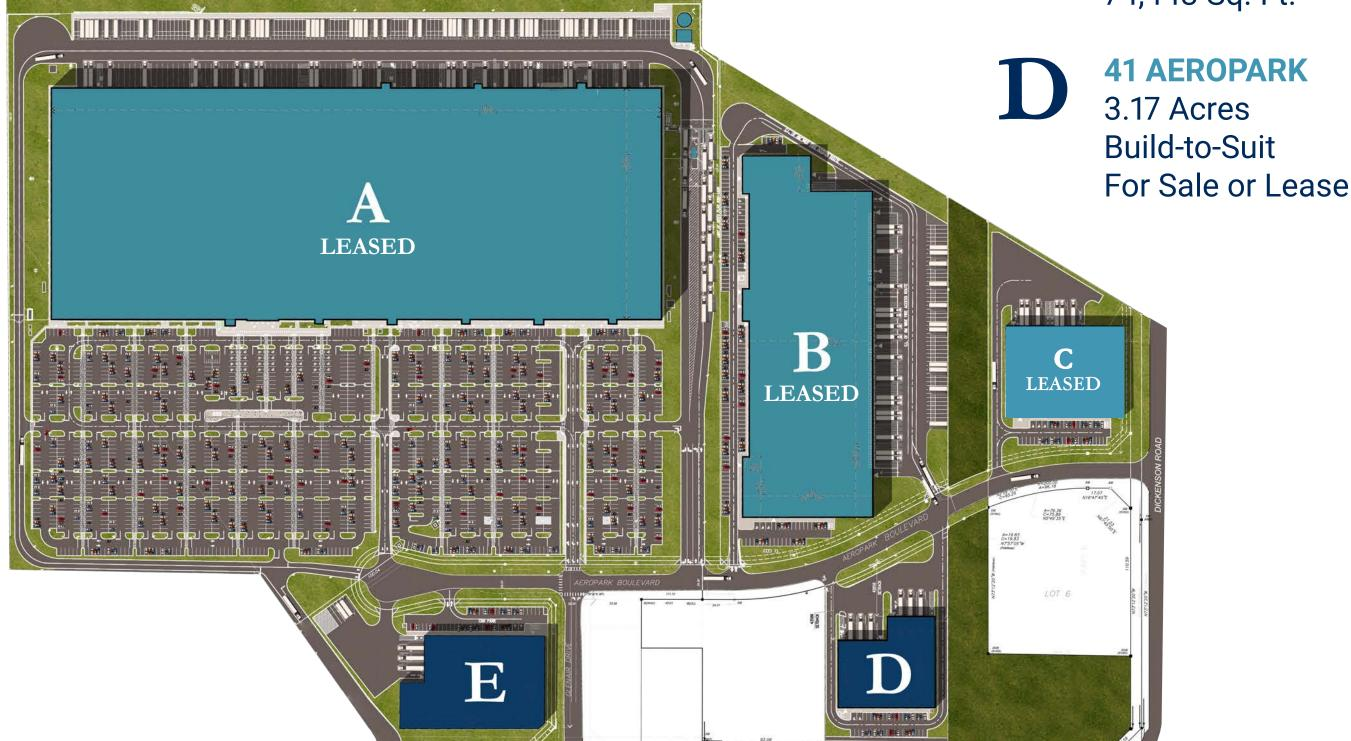
ADAM LAMBROS

Director, Development (416) 915-1972 alambros@panattoni.com **Site Plan**



95 AEROPARK

Available Immediately 74,443 Sq. Ft.



95 AEROPARK BLVD OVERVIEW



Size

74,443 Sq. Ft.



Clear Height

40 FT



Shipping

8 Truck Level Doors; 1 Drive-In Door



Office Area

To-Suit



Parking

47 Car Parking Stalls



Lighting LED



Sprinklers

ESFR



Highways

Easy access to Hwy 403 & the QEW



Available Immediately




BUILDING PHOTOS

95 Aeropark Blvd







Available Immediately & Ready for Fixturing





For Sale, Lease or BTS



Size

58,507 Sq. Ft.



Clear Height

40 FT



Shipping

6 Truck Level Doors; 1 Drive-In Door



Office Area

3,204 Sq. Ft.



Parking

34 Car Parking Stalls



Lighting

LED



Sprinklers

ESFR

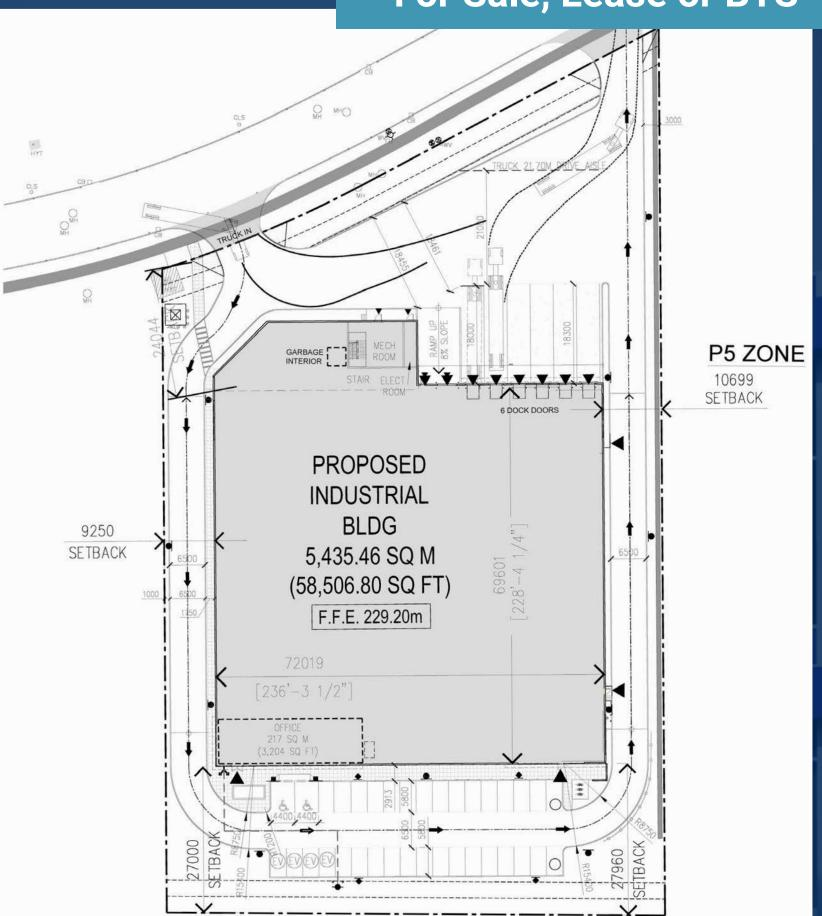


Highways

Easy access to Hwy 403 & the QEW



AvailableCall for details



MISSISS AUGA 407 **MILTON** 401 OAKVILLE 407 QEW BURLINGTON HAMILTON **AEROPARK BOULEVARD** 403

HIGHWAYS & LOCATION

The Park is situated adjacent to John C. Munro Hamilton International Airport, Canada's largest cargo and courier airport. The site's close proximity to the Lincoln Alexander Parkway and Highway 403 provides 400 series connections to major markets across the GTA and the Detroit and Buffalo border crossings. This easily accessible site will allow users to draw from the robust labour force Hamilton has to offer with 8.4 Million people within 100 km.

John C. Munro Airport 3.5 km

Lincoln Alexander Parkway 7.2 km

Downtown Hamilton 9.9 km

CN Hamilton Yard 12 km

Highway 403 10.5 km

Highway 401 47.9 km Downtown Toronto

81 km

Pearson International Airport 76 km

Buffalo (Rainbow Peace Bridge) 81.3 km

Detroit Ambassabor Bridge 306 km

WEST HARBOUF HAMILTON GO CENTRE MOUNTAIN TRANSIT CENTRE

NEARBY TRANSIT ROUTES

The Park has excellent public transit access with the A Line Express, a north-south express route that travels from downtown Hamilton to the Hamilton International Airport, with plenty of stops along the way. This route also provides access to the Hamilton GO Transit Centre (a terminal stop for Lakeshore West Line trains and a major hub for Go Transit bus and rail) thereby providing connections across the entire GTA.





16, 18, 40 & 47 GO Bus

Lakeshore West GO

1 King

27 Upper James

20 A Line Express

44 Rymall





CITY OF HAMILTON

Total Population 583,433

Median Household Income \$81,129 Median Age

41.8

- Hamilton is home to world-class advanced manufacturers, who contribute 4% of Ontario's total economy (\$12B annually).
- Hamilton offers quick access to 3 major airports, the John C. Munro Hamilton International Airport (Canada's top multi-modal cargo & courier airport), Lester B. Pearson International Airport in Toronto, and Buffalo Niagara International Airport.
- The Queen Elizabeth Way provides ready access to both the Greater Toronto Area, a regional market of over six million people, and Highway 401.
- CP and CN Rail, Canada's two national railways, provide complete rail freight services across North America for Hamilton's industries.
- Easy access to major 400 series highways and multiple international border crossings allow for quick and easy movement across the GTA.

5 KM Population 10 KM Population 20 KM Population

64,718

347,005

626,021



AEROPARK BOULEVARD

Hamilton, Ontario

Panattoni Development Company Canada 185 The West Mall Suite 860 Toronto, Ontario, Canada M9C 5L5 panattonicanada.com For more information, please contact:

ADAM LAMBROS

Director, Development (416) 915-1972 alambros@panattoni.com

No warranty or representation, expressed or implied, is made as to the accuracy of the information contained herein, and same is submitted subject to errors, omissions, change of price, rental or other conditions, withdrawal without notice, and to any specific marketing condition, imposed by our principals.